



ThreeT
Thematic Trail Trigger

FINAL CONFERENCE
MALTA
14th Sept 2022

PP8_VMÖH, Hungary







Vas County as a geographical unit

- Location: Western Hungary, at the foot of the Alps and the big Hungarian plain
- Border with: Austria & Slovenia



Total area: 3.336 km²
Population: 253.429

Population density: 76 people/km²

• Settlement system: 203 villages and 13 cities

• Capital city: Szombathely - built upon the ruins of Savaria, the ancient seat of the Roman Pannonia Superior province.



Vas County as a business gate

Hungary's western gate to Europe

→ Decisive role in <u>development of local economy and society focusing on R&D</u>

Business fields:

- Automotive industry
- Machine industry and engineering
- Textile industry
- Wood and furniture industry
- Food industry
- Agriculture
- Tourism and culture (!)



Strong presence of multinational companies!









Vas County Government Office as ThreeT project partner

Economic organization of the Vas County Government

Largest project developer in the region in terms of domestic and international grants, too

Competences:

- Organizing of county level regional development and mezo-level spatial planning
- Boosting economic & infrastructural development
- Managing and developing of international relations
- Participating in preparation, coordination and realization of development initiatives in and around Vas County
- Mobilizing partnerships of professional organizations in business, cultural and civic spheres of life











GI05391



Action Plan

for strengthening Vas County existing trail network, developing existing competences and advertising a sense of ownership and "forwarding" among the trail service providers

Coordination - Expansion - Development









Action Plan

for strengthening Vas County's
existing trail
network, developing existing
competences
and advertising a sense of
ownership and
"forwarding" among the trail
service
providers

Coordination – Expansion – Development



ACTION PLAN - ORIGINAL POLICY INSTRUMENT ADDRESSED:

Territorial and Settlement Development Operational Programme 2014-2020 (TSDOP 2014-2020)

Priority 1B "Using endogenous territorial potentials of tourism to increase employment"

Investment Priority 6 "Preserving and protecting the environment and promoting resource efficiency"



"To foster socially inclusive and environmentally sustainable tourism development through supporting infrastructure and service development activities of territorially integrated, thematic tourism packages"

OP is national, but its implementation is based on county strategies!

OUR AIM: Improving OP governance and quality of supported thematic trail projects!



ACTION PLAN – REVISED POLICY INSTRUMENTS ADDRESSED:

Why the change?

- 1. Programme timing → TSDOP 2014-2020 out of funds
- 2. Lots of ThreeT GPs → Inspires *lot of projects*

Revised PI list:

- 1. TSDOP 2014-2020 IP6 / Original → project level intervention (Action 2)
- 2. TSDOP PLUS 2021-2027 → policy level intervention (Action 1)
- 3. INTERREG AT-HU & INTERREG SI-HU → project level intervention (Action 2 and 3)



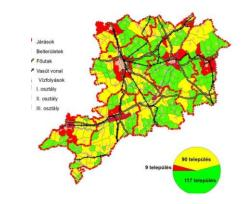



Integrated Territorial Programme of Vas County (ITP)

Defining the strategic aspects of tourism development in the region!

Its tourism-relevant concepts:

- a.) Any tourism development initiative needs to be based on and extend from the existing network of microregional centres
- b.) Thematic offers for well-defined user segments (cycling, angling, canoeing, etc.) and county level coordination
- c.) Active tourism offers in nature parks
- d.) *Network based products* with good quality infrastructures and services



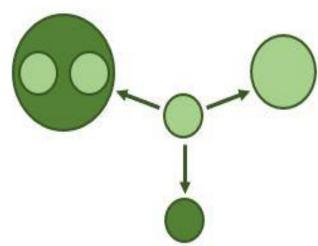




The model for Action Plan of PP8 – approved by PP8 Stakeholder Group members

- Focusing on the regional big picture strengthening the network
- Building on existing competences
- Funneling visitors to other experiences through a wider service portfolio
- 3 approaches:
 - √ Coordination
 - ✓ Expansion
 - ✓ Development









Action 1 - COORDINATION

	Establishing Vas County Trails brand
Main content	Regional Branding Integration with Production of Thematic Trail Development Manual
GP adopted	GP3 Kujawsko-Pomorskie Tourist Passport (Poland, PP5)
Pl relevance	The action serves as a blueprint for regionally coordinated trail visibility around the country.
Stakeholders involved	 ✓ Vas County Government ✓ Vas County Government ✓ Ministry of Finance, MA for Regional Development Operational Programmes ✓ ThreeT Stakeholder Group Members ✓ Municipalities and local tourism coordination bodies in Vas County ✓ Vas County Tourism Association ✓ VELOREGIO project consortium (ATHU) ✓ HINGE Stakeholder Group Members (EUKI Call)
Activities executed	 Contribution to the revision of local & national level policy documents Contribution to the preparation and finalization of Action 1 outputs Organization of ThreeT Phase2 Stakeholder Table meetings Quarterly monitoring activities Seeking cross-fertalization possibilities
Deliverables	 ✓ Integrated Territorial Program of Vas County ✓ Territorial Development Program of Vas County focusing on the establishment of a "green", environmentally-friendly Vas County ✓ Cycling Tourism Strategy of Vas County - Fostering enhanced eco-tourism planning and developing Vas County cycling tourism in general ✓ Cycling Network Plan of Vas County - supporting transport and cycling developments in Vas County promoting environmentally-friendly transport and tourism trails ✓ Trail Development Manual with special attention to Cycling Routes (Professional Methodological Guide) ✓ Strategy for the preparation of future, sustainable bilateral cycle routes and hiking trails (Strategic study)



Action 2 - EXPANSION

	Network of smaller or less visible archaeological/industrial attractions and secondary side-themes to provide value added to other trails and gain own "treasure-hunt" niche
Main content	Regional thematic route/map that links smaller archeological and industrial heritage sites in an experience-based and sustainable way and pairs up cultural routes with green "sideshow attractions" and vice versa
GP adopted	GP37 Parks and Museums of Val di Cornia (Italy, PP2) GP45 Nature tours entitled "Along the Lower Vistula Fortifications Trail" (Poland, PP5)
PI relevance	The action is primarily impacting regional and cross-border tourism through projects designed and submitted during the ThreeT period.
Stakeholders involved	 ✓ Vas County Government Office ✓ ThreeT Stakeholder Group Members ✓ 'Roaming along County Values' TSDOP financed project team ✓ ARCHEODANUBE stakeholder group members (ATHU) ✓ HINGE Stakeholder Group Members (EUKI Call)
Activities executed	 Participation on Action 2 related external events, promoting Action 2 activities Contribution to the preparation and finalization of Action 2 output Organization of ThreeT Phase2 Stakeholder Table meetings Quarterly monitoring activities Seeking cross-fertalization possibilities
Deliverables	✓ 'Roaming along County Values' TSDOP financed project – Marketing Strategy document



Action 3 - DEVELOPMENT

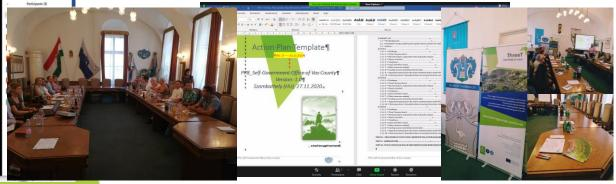
	Service and attraction development of existing regional trails, focusing on local heritage and identity
Main content	Local products and services organised into high quality thematic trail(s) Mapping, linking, developing and showcasing local services organically, creating flowing tourist experience
GP adopted	GP11 Network of Hiking and Biking Trails in the Transylvanian Highlands (RO, PP7) GP22 Dingli Heritage Trail (Malta, PP4)
PI relevance	Multiple project level interventions in cross-border ERDF. The goal is the development and gradual dissemination of quality standards and scope of smart solutions in traditional local services. Focus on identity-building & sustainability.
Stakeholders involved	 ✓ Vas County Government Office ✓ ThreeT Stakeholder Group Members ✓ EU CYCLE project consortium and stakeholder group members (Interreg Europe) ✓ VELOREGIO project consortium and stakeholder (ATHU) ✓ SI-HU PRO project consortium and stakeholder group members (SIHU) ✓ HINGE Stakeholder Group Members (EUKI Call)
Activities executed	 Participation on Action 3 related external events, promoting Action 3 activities Contribution to the preparation and finalization of Action 3 outputs Organization of ThreeT Phase2 Stakeholder Table meetings Quarterly monitoring activities Seeking cross-fertalization possibilities
Deliverables	 ✓ Guide2Visit Mobile-assisted visitor flow system for new area trail ✓ Thematic Trail Development Manual with special attention to Cycling Routes (Professional Methodological Guide) HU, ENG, DE ✓ Strategy for the preparation of future, sustainable bilateral cycle routes and hiking trails (Strategic study) HU, DE

SUCCESS FACTORS



Very active Stakeholder Group Team (more than 30 members!)





- Knowledge transfer in regional / national / international level
- Action Plan jointly discussed and approved by the Stakeholder Group members (2021)
- Action Plan endorsed by the Ministry of Finance, MA for Regional Development Operational Programmes (2021)
- Action Plan / Action 1 Trail Development Manual with special attention to Cycling Routes

 → Professional Methodological Guide as on official implementation Annex to TSDOP PLUS

 2021-2027 Call 1.1.3-21 !!!
- Future collaboration opportunities and common project development in the forthcoming months





Thank you for your attention!

dr. Péter Balázsy, Head of Office PP8_VMÖH, Hungary

Web: www.vasmegye.hu

Email: threet@vasmegye.hu

